

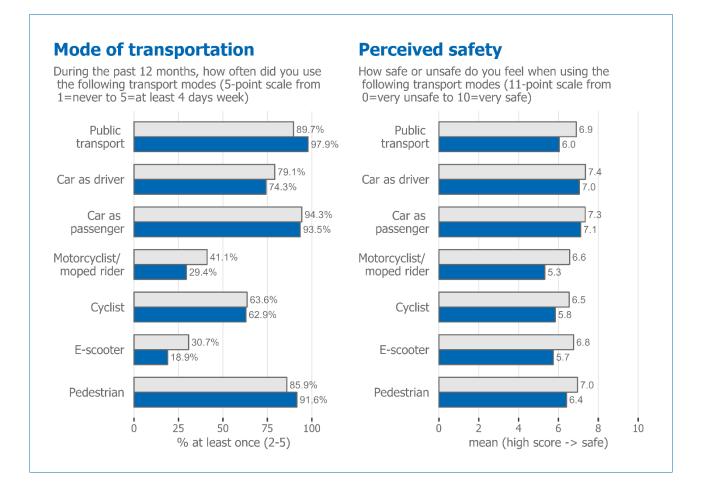
# Mexico ESRA3 Country Fact Sheet

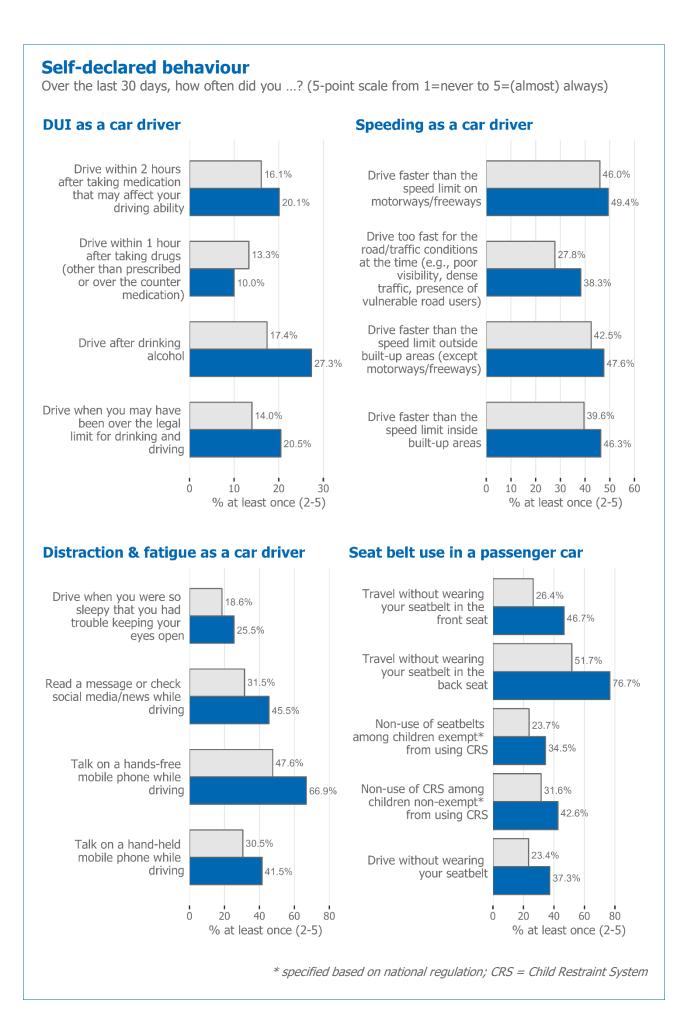
Version 2 (01/2024)

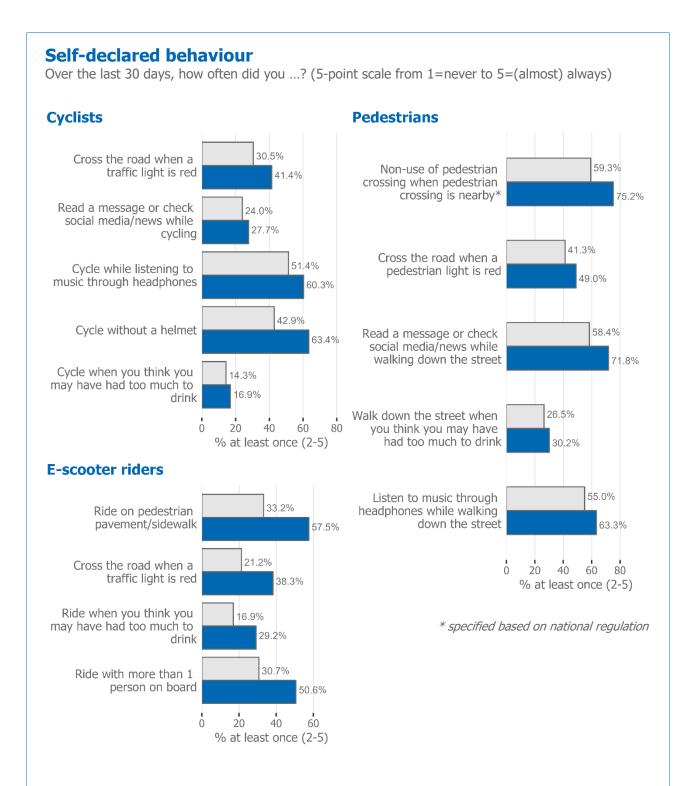
ESRA (E-Survey of Road Users' Attitudes) is a joint initiative of road safety institutes, research centres, public services, and private sponsors from all over the world. The aim is to collect and analyse comparable data on road safety performance and road safety culture. The ESRA data are used as a basis for a large set of road safety indicators. These provide scientific evidence for policy making at national and international levels. Vias institute in Brussels (Belgium) initiated and coordinates ESRA, in cooperation with ten steering group partners (BASt, DTU, IATSS, ITS, KFV, NTUA, PRP, SWOV, TIRF, University Gustave Eiffel). At the heart of ESRA is a jointly developed questionnaire survey, which is translated into national language versions<sup>1</sup>. The themes covered include: self-declared behaviour, attitudes and opinions on unsafe traffic behaviour, enforcement experiences and support for policy measures. The survey addresses different road safety topics (e.g. driving under the influence of alcohol, drugs and medicines, speeding, distraction) and targets car occupants, motorcyclists and moped riders, cyclists, riders of e-scooters and pedestrians.

This fact sheet contains the key results of the ESRA3 survey, which was conducted simultaneously in 39 countries in 2023. In total this online panel survey collected data from more than 37,000 road users (932 in Mexico, aged 18-74). The ESRA3 survey in Mexico was supported by Fundación MAPFRE. An overview of the initiative and more results are available on <u>www.esranet.eu</u>.

The following figures show a core set of variables in which Mexico (blue bar ) is compared with the America8 ESRA3 mean<sup>2</sup> (grey bar ).







#### Sample size\*\*

Road users who use each transport mode at least a few days per month.

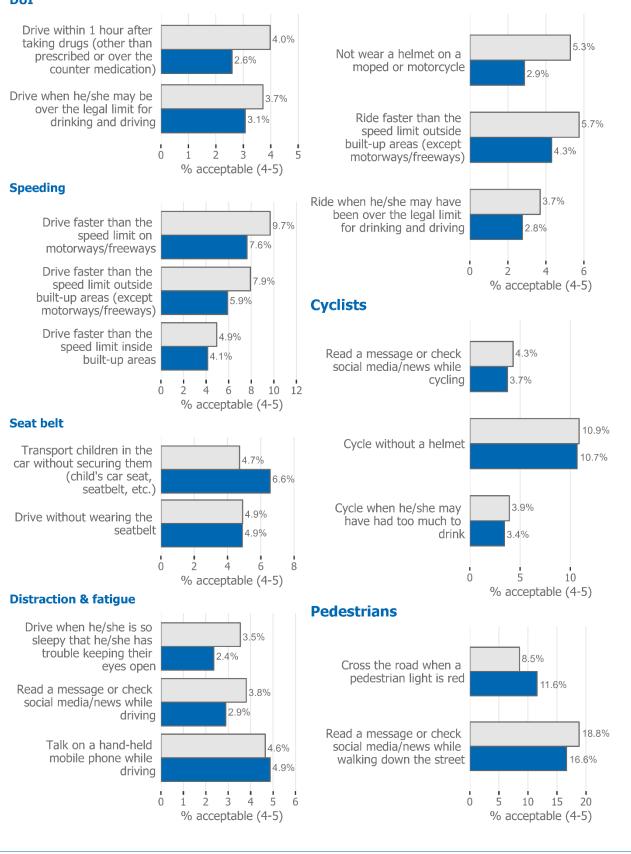
Mode of transportation	Mexico	America8
Car drivers	647	5,894
Car drivers who transported children (<18y) exempt $^{*}$ from using CRS	392	2,970
Car drivers who transported children (<18y) non-exempt $^{*}$ from using CRS	403	3,149
Car passengers	758	6,389
Cyclists	437	3,967
E-scooter riders	91	1,683
Pedestrians	789	6,187

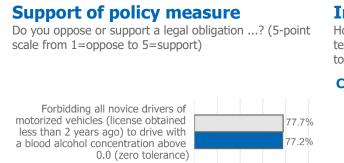
### **Personal acceptability**

How acceptable do you, personally, feel it is to ...? (5-point scale from 1=unacceptable to 5=acceptable)

Motorcyclists & moped riders

## Car drivers





Requiring all cyclists to wear a helmet

Limiting the speed limit to 30 km/h in all built-up areas (except on main thoroughfares)

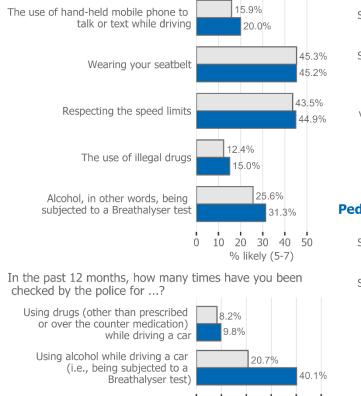
Forbidding all drivers of motorized vehicles to use a hand-held mobile phone while driving

Forbidding all drivers of motorized vehicles to drive with a blood alcohol concentration above 0.0 (zero tolerance)

#### Enforcement

On a typical journey, how likely is it that you (as a car driver) will be checked by the police (including camera's or radars) for ...? (7-point scale from 1=very unlikely to 7=very likely)

0 20



0 10 20 30

40 50

% at least once

#### Infrastructure

How would you rate the roads that you regularly use in terms of safety ...? (7-point scale from 1=very unsafe to 7=very safe)

#### **Car drivers**

79.3%

81.3%

73.6%

75 1%

40 60 80 100

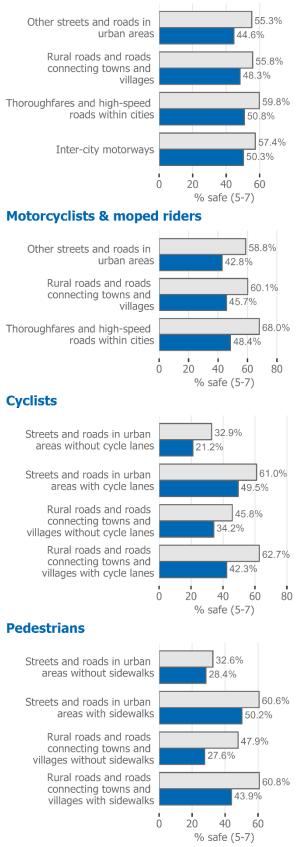
% support (4-5)

86.2%

54.8%

63.5%

87.7%



### **Background Data**

Basic data of Mexico in relation to the America8<sup>3</sup> mean.

Exposure		
	year	Mexico
total length of roads (km)	2020	397,938
total length of motorways (km)	2020	10,843
vehicle kilometres (total in millions)	2017	177,548
motorisation rate (motor vehicles/1000 inhab.)	2015	317.3
Source: IRF, Geneva, Switzerland; WHO (2018)		

#### Persons killed in road crashes by age, gender and transport mode

	Mexico		America8*	
	absolute number	%	absolute number	%
0-14	NA	NA	1,426	2.9
15-17	NA	NA	1,402	2.8
18-24	NA	NA	7,421	14.9
25-49	NA	NA	20,862	41.8
50-64	NA	NA	10,319	20.7
≥65	NA	NA	8,152	16.3
unknown age	NA	NA	278	0.6
male	12,671	79.0	83,692	77.7
female	3,368	21.0	23,889	22.2
unknown gender	0	0.0	105	0.1
car (including taxi)	NA	NA	15,805	31.7
moped	NA	NA	10.409	20.0
motorcycle	NA	NA	10,408	20.9
bicycle	NA	NA	1,545	3.1
pedestrian	NA	NA	8,934	17.9
other	NA	NA	13,168	26.4
TOTAL	16,039	100.0		100.0
fatalities per 1,000,000 inhab.	133.5		131.3	

Data of Mexico from 2015. America8\* based on the most recent data available by country. Due to missing data, not included in mean for age and transport modes: Brazil, Mexico, Panama, Peru. The mean for gender and 'fatalities per 1,000,000 inhab.' includes all countries. Source: <u>OECD; WHO (2018)</u>

Population			
	year	Mexico	America8
population	2021	126,705,138	820,247,698
density (inhab./km <sup>2</sup> )	2021	65.2	25.9
males (% of total)	2021	48.8	49.3
females (% of total)	2021	51.2	50.7
urban (% of total)	2021	81.0	83.5
internet users (per 100 people)	2021	75.6	84.2
Source: World Bank			

Traffic legislation in Mexico	
Speed limits for passenger cars:	(km/h)
motorways	45-110
rural roads	20-90
urban roads	20-70
Drink-driving:	BAC limits (g/l)
max. BAC for drivers	NA
max. BAC for young/novice drivers	NA
max. BAC for professional drivers	NA
Existence of drug-driving law	Yes
Protective systems:	
obligation to use seatbelt in front seat	Yes
obligation to use seatbelt in rear seat	Yes
obligation to use child restraint systems for transport of children	No
obligation to use a helmet as a motorcyclist	No
Prohibition to use mobile phone while driving (hand-held)	No
Source: WHO (2018); IRTAD	

<sup>1</sup> Please note that this country fact sheet has been written in British English. Exact wording of items and spelling was adapted according to the needs of the national language versions of the ESRA3 survey.

<sup>2</sup> The America8 ESRA3 mean is based on the results of the eight North and Latin American countries participating in the ESRA3 survey: Brazil, Canada, Chile, Colombia, Mexico, Panama, Peru, United States.

<sup>3</sup> The America8 mean used in the background data is based on the national data of the eight North and American countries participating in the ESRA3 survey (for countries see footnote 2 above).

The ESRA3 survey in Mexico was supported by Fundación MAPFRE.

Please refer to this document as: Vias institute. (2023). *Mexico – ESRA3 Country Fact Sheet. ESRA3 survey (E-Survey of Road users' Attitudes).* Version 2 (01/2024). [Fact sheet]. <u>https://www.esranet.eu/storage/minisites/esra2023countryfactsheetmexico.pdf</u>

For more information: www.esranet.eu or email esra@vias.be

