

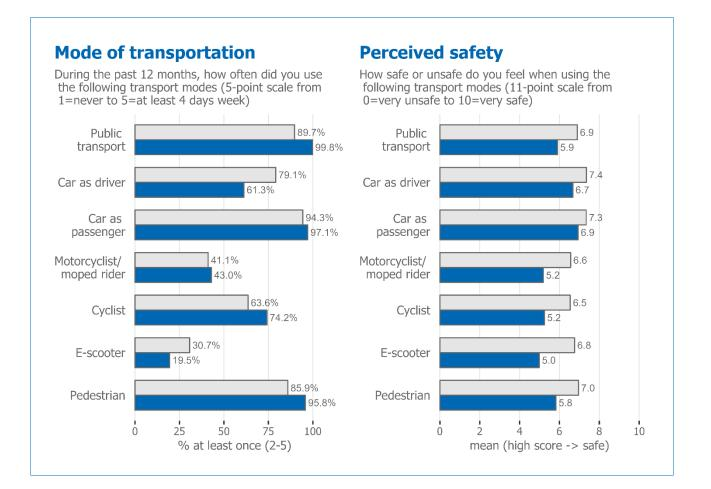
Colombia ESRA3 Country Fact Sheet

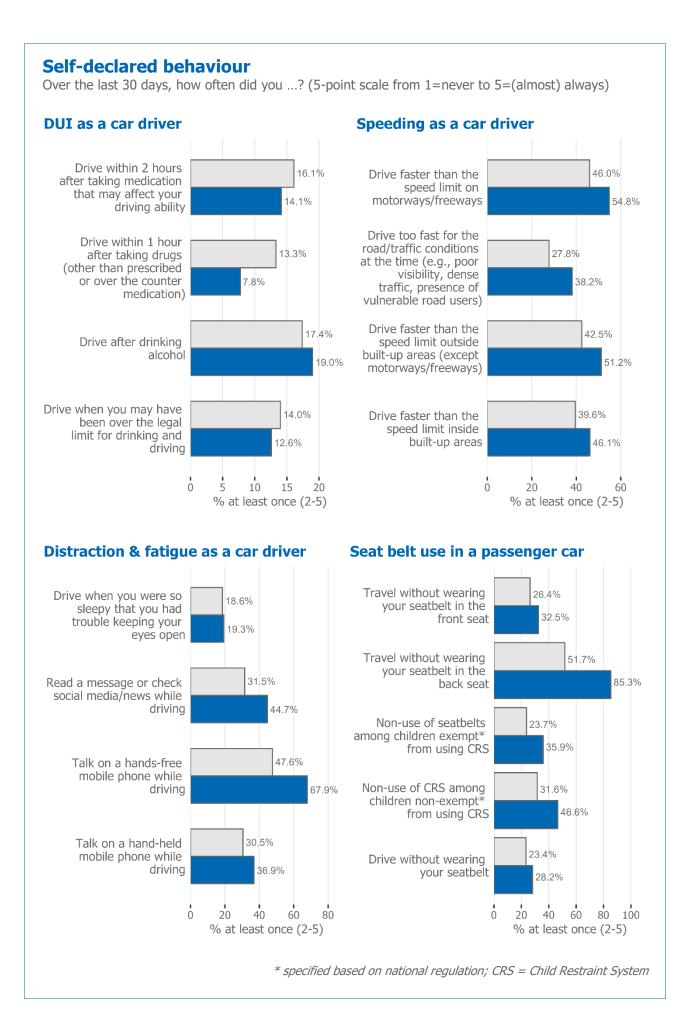
Version 2 (01/2024)

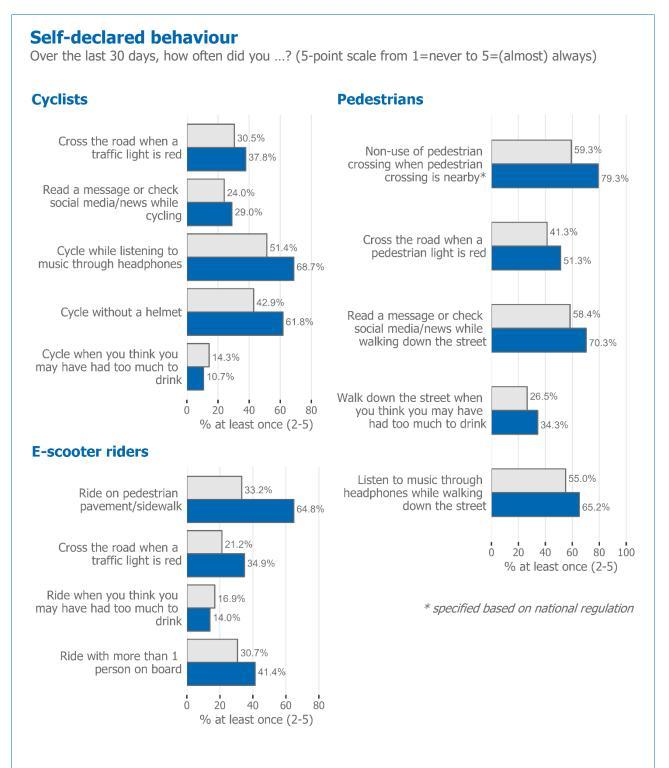
ESRA (E-Survey of Road Users' Attitudes) is a joint initiative of road safety institutes, research centres, public services, and private sponsors from all over the world. The aim is to collect and analyse comparable data on road safety performance and road safety culture. The ESRA data are used as a basis for a large set of road safety indicators. These provide scientific evidence for policy making at national and international levels. Vias institute in Brussels (Belgium) initiated and coordinates ESRA, in cooperation with ten steering group partners (BASt, DTU, IATSS, ITS, KFV, NTUA, PRP, SWOV, TIRF, University Gustave Eiffel). At the heart of ESRA is a jointly developed questionnaire survey, which is translated into national language versions¹. The themes covered include: self-declared behaviour, attitudes and opinions on unsafe traffic behaviour, enforcement experiences and support for policy measures. The survey addresses different road safety topics (e.g. driving under the influence of alcohol, drugs and medicines, speeding, distraction) and targets car occupants, motorcyclists and moped riders, cyclists, riders of e-scooters and pedestrians.

This fact sheet contains the key results of the ESRA3 survey, which was conducted simultaneously in 39 countries in 2023. In total this online panel survey collected data from more than 37,000 road users (909 in Colombia, aged 18-74). The ESRA3 survey in Colombia was supported by Fundación MAPFRE. An overview of the initiative and more results are available on <u>www.esranet.eu</u>.

The following figures show a core set of variables in which Colombia (blue bar) is compared with the America8 ESRA3 mean² (grey bar).







Sample size**

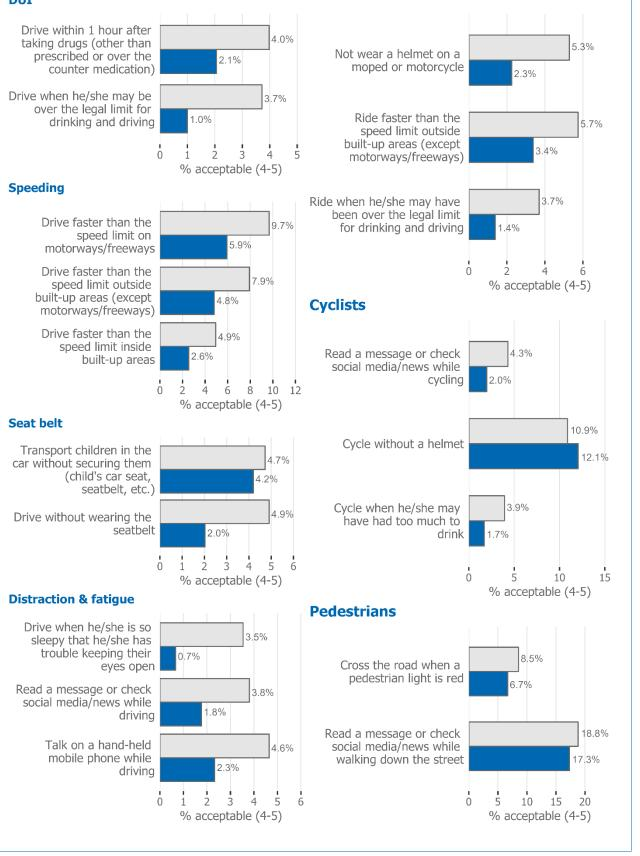
Road users who use each transport mode at least a few days per month.

472	5,894
	0/00 !
293	2,970
291	3,149
797	6,389
510	3,967
87	1,683
805	6,187
	291 797 510 87

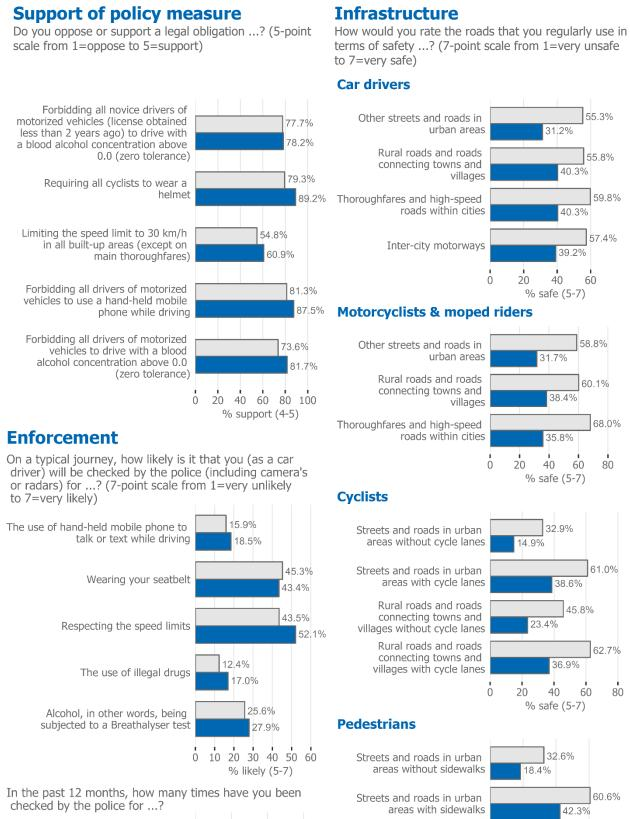
Personal acceptability

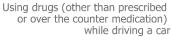
How acceptable do you, personally, feel it is to ...? (5-point scale from 1=unacceptable to 5=acceptable)

Car drivers

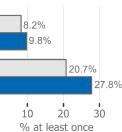


Motorcyclists & moped riders





Using alcohol while driving a car (i.e., being subjected to a Breathalyser test)



Ö

Ó

20

47.9%

45.5%

60

60.8%

27.6%

40

% safe (5-7)

Rural roads and roads

connecting towns and

Rural roads and roads

connecting towns and

villages with sidewalks

villages without sidewalks

Background Data

Basic data of Colombia in relation to the America8³ mean.

Exposure		
	year	Colombia
total length of roads (km)	2019	205,379
total length of motorways (km)	NA	NA
vehicle kilometres (total in millions)	2018	69,471
motorisation rate (motor vehicles/1000 inhab.)	2021	324.4
Source: IRF, Geneva, Switzerland; OECD		

Persons killed in road crashes by age, gender and transport mode

	Colombia		America	America8*	
	absolute number	%	absolute number	%	
0-14	219	3.0	1,426	2.9	
15-17	259	3.6	1,402	2.8	
18-24	1,317	18.2	7,421	14.9	
25-49	3,247	44.9	20,862	41.8	
50-64	1,221	16.9	10,319	20.7	
≥65	975	13.5	8,152	16.3	
unknown age	0	0.0	278	0.6	
male	5,974	82.5	83,692	77.7	
female	1,264	17.5	23,889	22.2	
unknown gender	0	0.0	105	0.1	
car (including taxi)	565	7.8	15,805	31.7	
moped	4,324	59.7	10 /09	20.9	
motorcycle	7,327	59.7	10,408	20.9	
bicycle	466	6.4	1,545	3.1	
pedestrian	1,552	21.4	8,934	17.9	
other	331	4.6	13,168	26.4	
TOTAL	7,238	100.0		100.0	
fatalities per 1,000,000 inhab.	140.5		131.3		

Data of Colombia from 2021. America8* based on the most recent data available by country. Due to missing data, not included in mean for age and transport modes: Brazil, Mexico, Panama, Peru. The mean for gender and 'fatalities per 1,000,000 inhab.' includes all countries. Source: <u>OECD; WHO (2018)</u>

Population			
	year	Colombia	America8
population	2021	51,516,562	820,247,698
density (inhab./km ²)	2021	46.4	25.9
males (% of total)	2021	49.3	49.3
females (% of total)	2021	50.7	50.7
urban (% of total)	2021	81.7	83.5
internet users (per 100 people)	2021	73.0	84.2
Source: World Bank			

Traffic legislation in Colombia	
Speed limits for passenger cars:	(km/h)
motorways	120
rural roads	120
urban roads	80
Drink-driving:	BAC limits (g/l)
max. BAC for drivers	0.20
max. BAC for young/novice drivers	0.20
max. BAC for professional drivers	0.20
Existence of drug-driving law	Yes
Protective systems:	
obligation to use seatbelt in front seat	Yes
obligation to use seatbelt in rear seat	Yes
obligation to use child restraint systems for transport of children	No
obligation to use a helmet as a motorcyclist	Yes
Prohibition to use mobile phone while driving (hand-held)	Yes
Source: WHO (2018)	

¹ Please note that this country fact sheet has been written in British English. Exact wording of items and spelling was adapted according to the needs of the national language versions of the ESRA3 survey.

² The America8 ESRA3 mean is based on the results of the eight North and Latin American countries participating in the ESRA3 survey: Brazil, Canada, Chile, Colombia, Mexico, Panama, Peru, United States.

³ The America8 mean used in the background data is based on the national data of the eight North and American countries participating in the ESRA3 survey (for countries see footnote 2 above).

The ESRA3 survey in Colombia was supported by Fundación MAPFRE.

Please refer to this document as: Vias institute. (2023). *Colombia – ESRA3 Country Fact Sheet. ESRA3 survey (E-Survey of Road users' Attitudes).* Version 2 (01/2024). [Fact sheet]. <u>https://www.esranet.eu/storage/minisites/esra2023countryfactsheetcolombia.pdf</u>

For more information: www.esranet.eu or email esra@vias.be

